# First record of *Nais elinguis* Müller, 1773 (Annelida: Oligochaeta: Naididae), Spatio-temporal patterns of its population density and biomass production along two estuaries in the South Caspian Sea, Mazandaran Province, Iran

## Tavol Koteri M.<sup>1</sup>; Fatemi S.M.R.<sup>1</sup>; Mousavi Nadushan R.<sup>2\*</sup>; Khodabakhshi M.<sup>3</sup>

Received: December 2017

Accepted: January 2017

#### Abstract

The cosmopolitan oligochaete worm, Nais elinguis, is common to fresh and brackish water habitats. This species was found while investigating the limnology of two rivers alongside the Iranian coasts and has not been reported in the Iranian freshwater fauna and Caspian Sea before. N. elinguis was collected bimonthly from Cheshmehkileh and Sardabrood estuaries using a Van Veen grab (0.03 m<sup>2</sup>) and Surber (0.1 m<sup>2</sup>, 0.2 mmmesh size) with three replicates from 6 stations from November 2014 through September 2015. The results of temporal distribution showed that the highest and lowest density and biomass of this species were in January  $(242.2\pm84.45 \text{ ind m}^{-2} \text{ and }$  $0.105\pm0.035$  g m<sup>-2</sup>) and in September (33.35\pm23.5 ind m<sup>-2</sup> and 0.010\pm0.006 g m<sup>-2</sup>) respectively which were significantly different (p < 0.05). Among the sampling stations, station (S1) within the river with freshwater showed higher density and biomass  $(273.5\pm87.35 \text{ ind m}^{-2} \text{ and } 0.116\pm0.036 \text{ g m}^{-2})$  than riverine brackish station (S2) within the mouth  $(39.8\pm22.6 \text{ ind m}^{-2} \text{ and } 0.013\pm0.006 \text{ g m}^{-2})$  and marine brackish station (S3)  $(0\pm0 \text{ ind } \text{m}^{-2} \text{ and } 0\pm0 \text{ g m}^{-2})$  which were significantly different (p<0.05). Density and biomass of this species in Cheshmehkileh River and estuary were more than that in Sardabrood. A significant correlation (p < 0.05) between the density and biomass of N. elinguis with environmental variables was found.

Keywords: Cheshmehkileh, Sardabrood, Estuaries, Nais elinguis, First record.

<sup>1-</sup>Department of Marine Biology, Faculty of Marine Science and Technology, Tehran Science and Research Branch, Islamic Azad University, Tehran, Iran

<sup>2-</sup>Department of Fisheries, Faculty of Marine Science and Technology, Islamic Azad University, North Tehran branch, Tehran, Iran

<sup>3-</sup>Department of Mathematics, Faculty of Mathematical Sciences, Shahid Beheshti University, Tehran, Iran

<sup>\*</sup>Corresponding author's Email: mousavi.nadushan@gmail.com

### Introduction

Aquatic oligochaetes are one of the main groups of macroinvertebrates and include about 1,100 species of 13 families (Martin et al., 2008) and have worldwide distribution. а They commonly inhabit sediments of rivers, streams, lakes, marshes, ponds, springs and ground-waters (Alves and Lucca, 2000; Wetzel et al., 2000; Collado and Schmelz, 2001; Montanholi-Martins and Takeda, 2001) showing that this species has been adapted to a very wide variety of habitats and environments, such as freshwater, brackish or sea water. In addition, certain Oligochaeta species are abundant in organically polluted waters because of the lack of competition and an abundant food supply coupled with a tolerance to reduced oxygen conditions (Brinkhurst and Jamieson, 1971); the reason why they are considered as an interesting bioindicator of water quality (Pinder, 1986). Most Species of naidid worms are cosmopolitan, occurring throughout the world (Wetzel et al., 2000) and due to their great ability to swim, they may have eyes, and are capable of exploring benthic habitat, (Erseus and Gustarsson, 2002) such as aquatic macrophytes (Alves and Gorni, 2007), mosses and liverworts; (Gorni and Alves, 2007), filamentous algae (Armendariz, 2000), sponges (Corbi et al., 2005), odonate larvae (Corbi et al., 2004) and gastropod mollusks (Gorni and Alves, 2006). Naididae is a large group of freshwater oligochaete (Milbrink, 1987; Chapman, 2001; Smutna et al., 2008), while 238 Naididae species are known worldwide (Martin et al., 2008) of which approximately 26 species belong to the genus Nais. Cheshmehkileh of Tonekabon and Sardabrood of Chalus Rivers are the most important, mountainous and permanent water rivers running from high elevation to the sea (southern waters of Caspian Sea). These rivers are important for the reproductive migration of two indigenous valuable fisheries species Salmo caspius (Caspian Salmon) and Rutilus frisii (Caspian Kutum) as well as for other migratory fish. For these reasons, the estuary of these rivers is regarded as a 'Protected Area' and is conserved by the Iranian Department of Environment.

Among studies on aquatic macroinvertebrates fauna in Iran. oligochaetes have been identified at the family level, and a few studies have been carried out at the species level. Besides, some work has been done regarding oligochaeta in Iran such as Stephenson (1920), Egglishaw (1980), Pourang (1996), Aliyev and Ahmadi (2010), Ahmadi et al. (2011, 2012), Ardalan et al. (2011), Basim et al. (2012), Jablonska and Pesic, (2014) and Nazarhaghighi et al. (2014). Based on these studies,, 23 species of aquatic oligochaetes have been reported from inland waters of Iran so far, 11 species from Naididae and only 2 species from the genus Nais: Ν. Communis (Stephenson, 1920) and N. Pardalis (Nazarhaghighi et al., 2014).

The aim of this study was to introduce *Nais elinguis* from Iran for the first time and its distribution pattern and density combined with some abiotic factors of their environments.

#### Materials and methods

The Cheshmehkileh is a mountainous and permanent river in the north of Iran (Mazandaran Province), with its origins in the Alamot region (north of central Alborz mountains) with a total length of approximately 80 km, average annual discharge of 55 million m<sup>3</sup>, average slop of 6.5 % and basin area of 1200 km<sup>2</sup>, entering the Caspian Sea in Tonekabon city. The Sardabrood is another mountainous and permanent river in the north of Iran (Mazandaran Province), originating in the Kelardasht (north of central region Alborz mountains) with a total length of approximately 67 km, average annual discharge of 100 million m<sup>3</sup>, average slop of 6.4 % and basin area of 450  $km^2$ , discharging into the Caspian Sea in Chalus city.

This study was carried out between November 2014 and September 2015 and random sampling was done at six stations with three replicates for each sampling along each river bimonthly (Fig. 1 and Table 1). Sampling was done using 0.03 m<sup>2</sup> Van Veen grab for soft sediments at the estuary area and  $0.1 \text{ m}^2$ , 0.2 mm-mesh size Surber for inner parts of the river with pebbles.

In total, 216 sediment samples (72 biotic and 144 abiotic) were collected. The samples were fixed in situ using a 5% formalin solution. In the laboratory, sediments were sieved through mesh sizes of 1, 0.5 and 0.25 mm and specimens were preserved in 70% ethanol and then sorted and counted under a stereomicroscope (Nikon SMZ800, Japan) and eventually the wet weight of worms was measured using a digital balance (0.0001 g, Mettler Toledo, AB204-N). For identification at species level, worm specimens were mounted on glass slides in Amman's lactophenol clearing agent (Smith, 2001) and covered by a coverslip and left for several hours to a day or two, and then for observation of setae and other details, a microscope was used (Nikon E200 & Nikon DIGTAL SIGHT DS Camera, Japan). The main identification keys used were Pinder (2010), Krieger and Stearns (2010), Smith (2001), Pinder and Brinkhurst (1994), Brinkhurst and Wetzel (1984), Brinkhurst (1986, 1971a,b).



Figure 1: Sampling areas.

In this study, environmental variables such as temperature and salinity in water and TOM and grain size in sediments were measured. Alongside with sampling biota, three sediment replicates were taken at each station for grain size and TOM analysis.

Station	Latitude	Longitude	Sampling location	Water type	Substratum nature	
<b>S</b> 1	N 36° 49' 6.3"	E 50° 52' 52.3"	Cheshmehkileh river	Freshwater	Gravel, Sand, Silt, Clay, Vegetation	
S2	N 36° 49' 20.0"	E 50° 53' 9.3"	Cheshmehkileh river mouth	Semibrackish	Gravel, Sand, Silt	
<b>S</b> 3	N 36° 49' 35.9"	E 50° 53' 24.6"	Cheshmehkileh estuary	Brackish	Sand, Silt, Clay	
<b>S</b> 1	N 36° 41' 11.9"	E 51° 23' 55.4"	Sardabrood river	Freshwater	Gravel, Sand, Silt, Clay, Vegetation	
S2	N 36° 41' 22.2"	E 51° 24' 8.7"	Sardabrood river mouth	Semibrackish	Gravel, Sand, Silt	
<b>S</b> 3	N 36° 41' 39.9"	E 51° 24' 26.3"	Sardabrood estuary	Brackish	Sand, Silt, Clay	

Table 1: Characteristics of sampling stations.

Organic matter content was measured by the weight lost during ashing; the sediment samples were oven-dried at 80  $^{\circ}$ C for 24 h, weighed to the nearest 1 mg, ashed at 550  $^{\circ}$ C for 2 h and reweighed, and the weight was expressed as the percentage of the total weight (Wildsmith *et al.*, 2011).

Grain size was analyzed by dry mechanical separation through а column of standard sieves of different mesh sizes, corresponding to classes described by Wentworth (1922): gravel (>2 mm), sand (2-0.063 mm), silt (0.063-0.004 mm) and clay (0.004-0.0002 mm). Particle sizes smaller than 0.063 mm (silt and clay) were measured by hydrometery (Densimetry) method. The relative content of the different grain-size fractions was expressed as a percentage of the total sample weight.

During sampling period, water temperature and salinity were measured *in situ* by multimeter portable HACH -HQ40d model.

The statistical analysis was performed by SPSS 22. Prior to the analysis, data were tested for normality using Kolmogorov-Smirnov test. If the data were normal, three-way analysis of variance (ANOVA) test was used to determine the relationship between the environmental and biological variables. Duncan's test (p<0.05) was then used to assess the significant differences among the stations and months of sampling. Also, relationships between the density and biomass of the *N. elinguis* and environmental variables were estimated using a Pearson's correlation coefficient (p<0.05).

#### Results

The systematic account and description for the described species is as follows: **Kingdom:** Animalia **Phylum:** Annelida Linnaeus, 1758 **Class:** Clitellata Linnaeus, 1740 **Subclass:** Oligochaeta **Order:** Haplotaxida Grube, 1850 **Family:** Naididae Ehrenberg, 1828 **Subfamily:** Naidinae Ehrenberg, 1828 **Genus:** Nais Müller, 1773 **Species:** Nais elinguis Müller, 1773 Prostomium is without proboscis and most specimens have no eyes. Worms are olive gray or dark yellow with brown spots (Fig. 2A). Worms body were 1.4 to 2.9 mm in length, 0.1 to 0.3 mm in diameter and the number of segments was 12–28. Dorsal chaetae beginning in segment VI (Fig. 2B), hairs 1–3 per dorsal bundle (most worms have 2-3 hairs per bundle), 140– 290  $\mu$ m long, needles 1–3 per dorsal bundle (most worms have 2-3 needles per bundle) (Fig. 2E, F). The needles with two long parallel teeth, distal (upper) tooth slightly longer than proximal (lower) tooth, 35-70  $\mu$ m long, with a distal nodulus (Fig. 2G). Ventral chaetae 2-5 per bundle, bifid crotchets, 40–105  $\mu$ m long, with a median or slightly distal nodulus, those of II-V 4– 5 per bundle and slightly longer, straighter and thinner than the rest, with upper tooth 1.5–2 longer and thinner than lower (Fig. 2D), Posterior ventral chaetae 2-3 per bundle (Fig. 2C). No sexual individuals were detected during the study period.

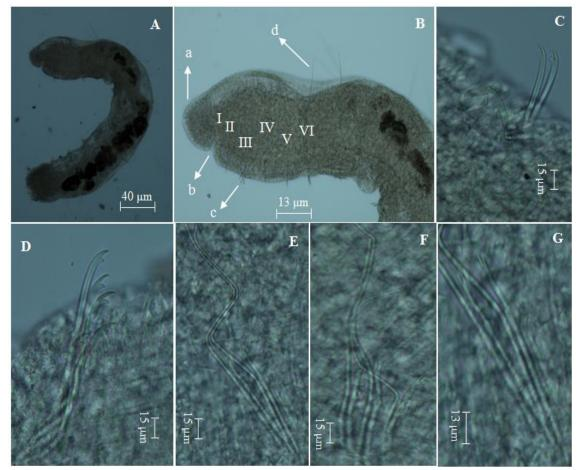


Figure 2: Nais elinguis. A, General body form; B, Anterior end of the body (a: Prostomium; b: Mouth; c: Ventral bundle; d: Dorsal hair chaetae beginning in segment VI); C, Ventral chaeta bundle in posterior part of body; D, Ventral chaeta bundle in anterior part of body; E, Dorsal chaeta bundle (2 hairs and 2 needles); F, Dorsal chaeta bundle (3 hairs and 3 needles); G, 2 dorsal needles chaeta.

In total, 526 individuals of *N. elinguis* were examined. During the present

study, this species occurs in stations 1 (river) and 2 (mouth) but absent in

stations 3 (estuary) in both sampling areas. Density and biomass of this species between sampling months and stations were significantly different (p < 0.05), as the highest average density and biomass were observed in Cheshmehkileh (station 1) in January  $(613.3\pm165 \text{ ind } \text{m}^{-2} \text{ and } 0.287\pm0.08 \text{ g})$ m<sup>-2</sup>) respectively, while the lowest of those were in all sampling months at stations 3 of both sampling areas  $(0\pm 0)$ ind  $m^{-2}$  and  $0\pm 0$  g  $m^{-2}$ ) (Table 2). Spatial distribution of *N. elinguis* between sampling stations showed significant differences (p < 0.05), in both sampling areas, freshwater stations (S1) within the river  $(273.5\pm87.35 \text{ ind } \text{m}^{-2})$ and  $0.116\pm0.036$  g m<sup>-2</sup>) showed higher average density and biomass than the semibrackish station (S2) within the (39.8±22.6 ind  $m^{-2}$ and mouth  $0.013\pm0.006$  g m<sup>-2</sup>) and brackish stations (S3) within the sea  $(0\pm0 \text{ ind m}^{-2})$ and  $0\pm0$  g m<sup>-2</sup>) (Fig. 4). In all sampling months station S1 had higher density and biomass than stations S2 and S3.

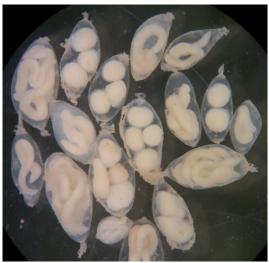


Figure 3: Oligochaeta cocoons with embryos.

No significant difference (p>0.05) was observed between the annual average density and biomass of this species for the two study areas, density and biomass of this species in Cheshmehkileh area (119.36±37.2 ind  $m^{-2}$  and 0.049±0.015 g m<sup>-2</sup>) was higher than that in Sardabrood (89.5±36.07 ind  $m^{-2}$ and 0.037±0.012 g  $m^{-2}$ ), respectively (Table 2).

		Cheshmehkileh			Sardabrod			
		S1	S2	<b>S</b> 3	S1	S2	<b>S3</b>	
November	Density	cd 466.7 ± 152.7 B	bc 66.7 ± 33.33 A	-	bc 300 ± 88.2 B	a 33.33 ± 24.33 A	-	
November	Biomass	$c \ 0.183 \pm 0.061 \ C$	$b \ 0.030 \pm 0.016 \ B$	-	bc 0.124 ± 0.033 C	a $0.007 \pm 0.005$ A	-	
Innuary	Density	d 613.3 ± 165 C	ab 44.44 ± 30 A	-	bc 255.6 ± 101.8 B	ab 55.6 ± 41 A	-	
January	Biomass	$d \ 0.287 \pm 0.08 \ C$	ab $0.014 \pm 0.01$ A	-	bc $0.108 \pm 0.045$ B	$a \ 0.011 \pm 0.007 \ A$	-	
March	Density	bc $280 \pm 95.4$ B	ab 11.21 ± 8.31 A	-	$c 400 \pm 152.8 \text{ B}$	-	-	
March	Biomass	abc $0.11 \pm 0.04$ B	$a \ 0.003 \pm 0.002 \ A$	-	$c \ 0.174 \pm 0.063 \ B$	-	-	
May	Density	$c 344.4 \pm 51 B$	c 122.2 ± 38.5 A	-	bc $233.3 \pm 66.6$ AB	b 100 ± 33.3 A	-	
wiay	Biomass	bc $0.137 \pm 0.02$ B	$c \ 0.051 \pm 0.01 \ AB$	-	bc $0.106 \pm 0.03$ AB	$b \ 0.04 \pm 0.012 \ A$	-	
July	Density	ab 122.2 ± 69.4 B	-	-	ab 144.4 ± 51 B	a 33.33 ± 26.4 A	-	
July	Biomass	ab $0.053 \pm 0.03$ B	-	-	ab $0.061 \pm 0.02$ B	$a \ 0.01 \pm 0.005 \ A$	-	
	Density	a 66.7 ± 46.6 A	ab 11.11 ± 9.24 A	-	a 55.6 ± 38 A	-	-	
September	Biomass	a $0.027\pm0.012~\mathrm{CB}$	$a\; 0.002 \pm 0.001 \ A$	-	$a\ 0.013\pm0.010\ AB$	-	-	
Annual	Density	$315.5 \pm 91.7 \text{ A}$	$42.6\pm19.9\ B$	-	$231.5\pm83\;A$	$37\pm25.23~\mathrm{B}$	-	
average	Biomass	$0.132\pm0.04~A$	$0.016\pm0.007~\mathrm{B}$	-	$0.1 \pm 0.033 \text{ A}$	$0.011 \pm 0.005 \; B$	-	

Table 2: Density (ind m<sup>-2</sup>) and biomass (gr m<sup>-2</sup>) of *Nais elinguis* (average±SD)

Different letters indicate significant differences among averages (p<0.05). Capital letters indicate variation among stations (horizontal), small letters indicate variation among months (vertical).

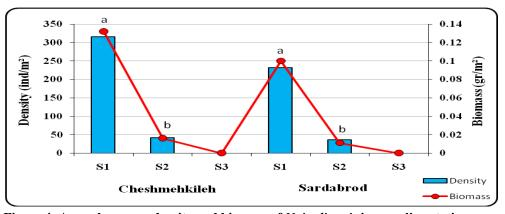


Figure 4: Annual average density and biomass of *Nais elinguis* in sampling stations Different letters indicate significant differences among averages (p < 0.05).

Temporal distribution of this worm among sampling months was significantly different (p<0.05), as the highest average of density and biomass of this worm were observed in January (242.2±84.45 ind m<sup>-2</sup> and 0.105 0.035 g m<sup>-2</sup>) respectively, while the lowest of those were in September (33.35±23.5 ind  $m^{-2}$  and 0.010±0.006 g  $m^{-2}$ ) (Fig. 5). The highest average density and biomass of this species in Cheshmehkileh area was in January and in May in the Sardabrood area, and the lowest of it in both areas was in September (Table 2).

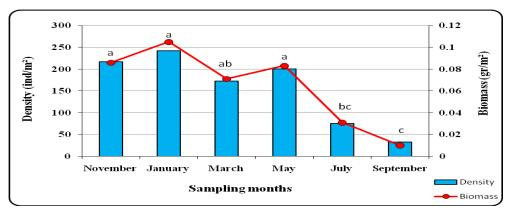


Figure 5: Density and biomass average of *Nais elinguis* among sampling months Different letters indicate significant differences among averages (p<0.05).

A significant correlation (p < 0.05)between the density and biomass of *N*. *elinguis* with environmental variables was found (Table 3); positive correlation was found between this species and gravel, silt and clay, while an inverse correlation was found with temperature, salinity, and a TOM and sand had a negative correlation.

T	able	3: Pea	rson's correlation	coefficient	between	density an	d biomass (	of the Nais	elinguis and
_		envii	ronmental variable	es.					
_			Temperature	Salinity	TOM	Gravel	Sand	Silt	Clay
	P	•	0.007 *	o <b>co =</b> *	0.000	o <b>o</b> o o *	· · · · · *	0.000	0.054

	Temperature	Salinity	ТОМ	Gravel	Sand	Silt	Clay
Density	- 0.397 *	- 0.635 *	- 0.039	0.280 *	- 0.557 *	0.220	0.276 *
Biomass	- 0.389 *	- 0.628 *	- 0.051	0.265 *	- 0.531 *	0.214	0.263 *
* Completion	is significant at the	0.05 10001					

Correlation is significant at the 0.05 level.

The lowest and highest average water temperatures were recorded as 10.2±0.1 °C and 30±0.1 °C in Cheshmehkileh (station 1) in March and Sardabrood (station 3) in July, respectively (Fig. 6).

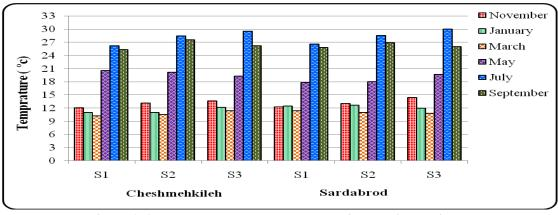


Figure 6: Annual average water temperature in sampling stations.

The lowest average salinity  $(0\pm0 \text{ ppt})$  was observed in all sampling months in stations 1 (fresh water) in both rivers and the highest average of it  $(11.61\pm0.01 \text{ ppt})$  was in Sardabrood in station 3 (brackish) in July (Fig. 7).

According to the annual average, salinity level of Sardabrood area  $(5.77\pm4.71 \ \%)$  was slightly higher than that in the Cheshmehkileh area  $(5.64\pm4.39 \ \%)$ .

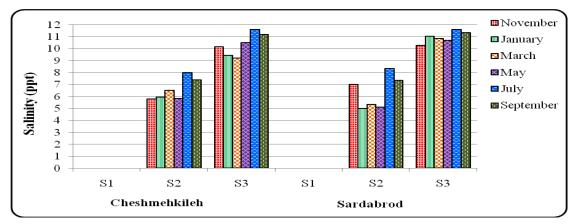


Figure 7: Annual average of water salinity in sampling stations.

Also the highest average percentage of total organic matter (TOM) (3.97±0.005 %) was measured in May in Sardabrood (station 3) and the lowest average of it

(1±0.008 %) was in January in Cheshmehkileh (station 2) (Fig. 8). According to the annual average, percentage of TOM in the Sardabrood

%).

area  $(2.20\pm0.87 \%)$  was higher than that in the Cheshmehkileh area  $(1.94\pm0.89)$ 

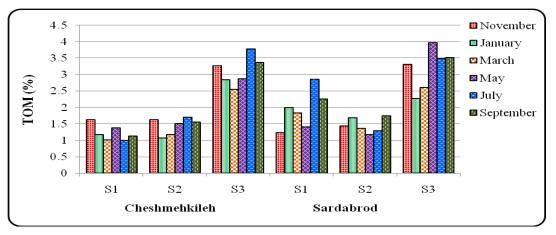


Figure 8: Annual average of TOM percentage in sampling stations.

The lowest average of gravel percentage  $(0\pm0 \%)$  were observed in all sampling months in stations 3 in both estuaries and the highest average of it  $(36.55\pm0.05 \%)$  was in Cheshmehkileh (staion 1) in November (Fig. 9). According to the annual average, gravel percentage in the Cheshmehkileh area  $(14.73\pm15.01 \ \%)$  was higher than that in the Sardabrood area  $(11.51\pm11.08 \ \%)$ .

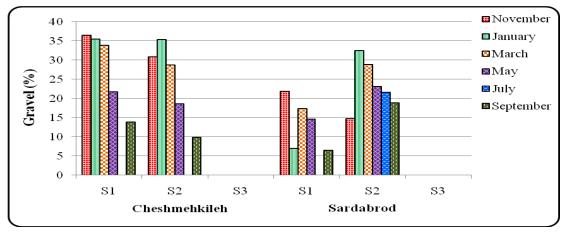
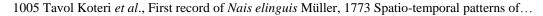


Figure 9: Annual average of gravel percentage in sampling stations.

The lowest average of sand percentage  $(42.81\pm1 \ \%)$  was observed in Cheshmehkileh (station 3) in July and the highest average of it  $(86.46\pm1 \ \%)$  was in Sardabrood (station 3) in July

(Fig. 10). According to the annual average, sand percentage in the Sardabrood area ( $70.28\pm9.55$  %) was higher than in the Cheshmehkileh ( $66.82\pm13.72$  %) area.



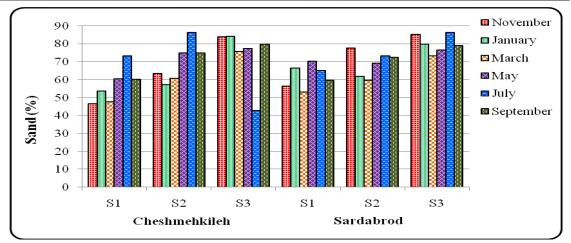


Figure 10: Annual average of sand percentage in sampling stations.

The highest average of silt percentage  $(38.44\pm1 \ \%)$  was measured in Cheshmehkileh (station 3) in July and the lowest average of it  $(3.46\pm1 \ \%)$  was in Sardabrood (station 2) in January

(Fig. 11). According to the annual average, silt percentage in the Cheshmehkileh area  $(12.19\pm7.06 \ \%)$  was slightly higher than in the Sardabrood  $(12.07\pm6.36 \ \%)$  area.

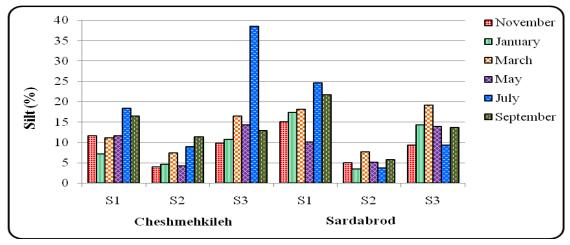
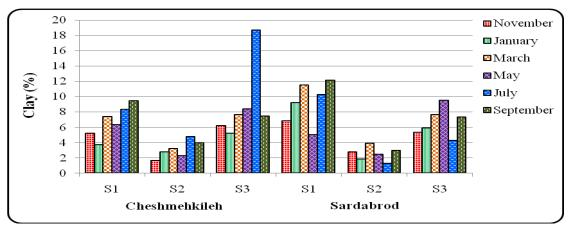


Figure 11: Annual average of silt percentage in sampling stations.

The highest average of clay percentage  $(18.7\pm1 \ \%)$  was observed in Cheshmehkileh (station 3) in July and the lowest average of it  $(1.28\pm1 \ \%)$  was in Sardabrood (station 2) in July (Fig.

12). According to the annual average, clay percentage of the Cheshmehkileh area ( $6.25\pm3.86$  %) was slightly higher than the Sardabrood area ( $6.10\pm3.42$  %).





According to the grain size, stations 3 in both estuaries had finest sediments while stations 1 and 2 showed the coarsest sediments.

#### Discussion

During one year sampling in Cheshmehkileh and Sardabrood estuaries, 526 individuals of *Nais elinguis* were obtained. This species was recorded for the first time from Iran. This paper updated a short checklist of Iranian aquatic oligochaetes to 24 species (for Naididae to 12 species and for *Nais* genus to 3 species). In Table 4, the identified species of Naididae from Iran until now are listed and *N. elinguis* was not on the list. In this study, *N. elinguis* was a permanent inhabitant during all periods of sampling.

	Species	Reference			
1	Aulophorus furcatus Oken, 1815	Ahmadi et al., 2012			
2	Chaetogaster diastrophus Gruithuisen, 1828	Stephenson, 1920			
3	Chaetogaster limnaei Baer,1827	Stephenson, 1920; Jablonska and Pesic, 2014			
4	Dero dorsalis Ferroniere, 1899	Jablonska and Pesic, 2014			
5	Dero digitata Müller, 1773	Nazarhaghighi et al., 2014			
6	Nais communis Piguet, 1906	Stephenson, 1920			
7	Nais pardalis Piguet, 1906	Nazarhaghighi et al., 2014			
8	Ophidonais serpentina Müller, 1774	Ardalan et al., 2011; Nazarhaghighi et al., 2014			
9	Pristina breviseta Bourne, 1891	Jablonska and Pesic, 2014			
10	Stylaria lacustris Linnaeus, 1767	Stephenson, 1920; Aliyev and Ahmadi, 2010; Ahmadi et al., 2012; Nazarhaghighi et al., 2014			
11	Slavina appendiculata dUdekem, 1855	Nazarhaghighi et al., 2014			

#### Table 4: List of identified Naididae species from Iran

According to the results of this study, *N. elinguis* strongly peaked at the initial cold period (from November to May) and fell at the time of summer solstice, whereas density and biomass of this species show a significant negative correlation (p<0.05) with water temperature (Table 3), also, the peak (higher mean numbers) appeared to link to the rather instable river flow regime (the first spate sampled) and the time of strong discharge fluctuations. In fact *N. elinguis* is a swimming naidid, occurring in superficial stony-sandy sediments of Cheshmehkileh and Sardabrood estuaries. However higher densities of N. elinguis from November to March were initially sustained by asexual reproduction (accelerated paratomy) (Loden, 1981). shift of asexual to sexual The reproduction entails cocoon production allows survival that during environmental stress adverse or conditions (Learner et al., 1978; Loden, 1981) remaining during the rest of the year until December. Coincidence of active mature individuals of N. elinguis in the winter and spring population explosion might be also explained as a dispersal strategy. N. elinguis might therefore be classified as species intolerant of "late spring-summer-early autumn conditions in Cheshmehkileh and Sardabrood estuaries. According to Learner et al. (1978), Paoletti and Sambugar (1984), Martinez-Ansemil and Collado (1996) and Juget and Lafont (1994), spring is a key period in the life cycle of N. elinguis in running waters. This temporal pattern was not similar to those observed on the Danube River in May (Martinovic-Vitanovic et al., 2007), or by Tas et al. (2011) (the highest density of N. elinguis in June).

The naid oligochaete N. elinguis was only observed in station 1 and 2, higher in fresh water than brackish ecosystems (p < 0.05), in both Cheshmehkileh and Sardabrood estuaries, while commonly found around the world in freshwater, tidal freshwater, and sometimes in brackish environments, it is rarely observed in higher salinity like marine coastal waters (Brinkhurst, 1982: Verdonschot, 1999). However, N.elinguis has been found in salinities up to 18 ppt (Bagge, 1969), brackish

water habitats (Davis, 1982; Pinder and Brinkhurst, 1994; Yildiz *et al.*, 2007), saline habitats (Pinder and Brinkhurst, 1994) and estuaries (Timm and Martin, 2015).

Substrates in both rivers in the Freshwater sampling stations (S1) were covered with vegetation in the littoral and some central zone, but in the brackish stations substrate (S2 and S3), vegetation covers were absent. N. elinguis is a tolerant and ubiquitous species, mostly abundant in flowing streams with abundant algal crops resulting from high nutrient input (Nijboer et al., 2004; Martinovic-Vitanovic et al., 2007) concluding that the main factors determining Naididae distribution and abundance are the nature of substrate and the presence and type of vegetation, as periphyton (vegetation habitat) offering shelter for their populations. Jablonska (2014) reported that N. elinguis was the dominating species in periphyton on concrete blocks. Arslan et al. (2014) also reported that most of the naidine taxa were found in Çatören Dam Lake stations, which contain a high density of aquatic vegetation.

Most naidid species are grazers, positively correlated with periphyton (Schenkova and Helesic, 2006); thus the abundance of the Naididae depends on the amount of periphyton (Baturina *et al.*, 2014). Verdonschot (2001) found that *N. elinguis* had no preference to any substrate type. Szczesny (1974) concluded that *N. elinguis* was a dominant species in the polluted section of a mountain river on natural, stony bottoms. Likewise, other studies found that this species occurred in fast flowing, polluted streams with stony bottoms (Learner *et al.*, 1978). Most species of *Nais* genus live in areas where the bottom is covered by sand, gravel or organic matter covered by aquatic plants (Lee and Jung, 2015).

Needle Naidid is a eurytolerant oligochaete and is the numerically dominant oligochaete in small estuaries. Beyond being the most abundant in Cheshmehkileh and Sardabrood estuaries. N. elinguis was also the most organism responsive to the environmental differences between the two estuaries and throughout the year. The lower abundance of N. elinguis in the lower reaches of both estuaries is indicative of reduced environmental stressors in the lower reaches. As was expected, the silt-clay composition of the sediments of Cheshmehkileh and Sardabrood estuaries did appreciably study period change during the especially in July and May and silt-clay percentages of Cheshmehkileh were approximately twice the amount found in Sardabrood. The trend of more silts and clays in the lower reaches was also noted by Lerberg et al. (2000); Mehdipour et al. (2018) and is thought to be function of particle settling rate. The absence of detectable patterns in the temporal and spatial measures of TOM of Cheshmehkileh and Sardabrood estuaries, similar to Sanger et al. (1999); Ghorbanzadeh Zaferani et al. (2017), likely indicates a relatively variable input of refractory organic material from the uplands to the sediments of the estuaries.

While there were no strong estuaryto-estuary differences in the water composition, there were significant differences in the sediment silt-clay and TOM range, and flushing rates between Cheshmehkileh and Sardabrood estuaries. These differences were a function of land cover and orientation between the two estuaries. Compared to Sardabrood estuary, Cheshmehkileh had a greater flushing rate, greater salinity fluctuation over annual cycle, which combined to create a more stressful environment in Cheshmehkileh estuary with less particulate organic matter (Fig. 8) as a food source for the benthos. These differences are most clearly reflected in the greater abundance of N. elinguis in Cheshmehkileh estuary compared to the Sardabrood estuary. Differential predation pressure could also be invoked to explain the differences in the abundance of N. elinguis between the estuaries, but the abundance of fishes was greater in Cheshmehkileh estuary than in Sardabrood during the autumn and winter (unpublished data). The greater macrobenthic abundance in Cheshmehkileh estuary in spite of the difference marked in predator abundance, strongly suggests that food supply, periphyton, and sediment quality had a greater effect on N. elinguis in these estuaries than predation pressure.

#### Acknowledgements

The authors are grateful to Dr. TarmoTimm, Estonian University of Life Sciences for assistance in confirmation of identified species.

#### References

- Ahmadi, R., Mohebbi, F., Hagigi, P., Esmailly, L. and Salmanzadeh, R., 2011. Macro-invertebrates in the Wetlands of the Zarrineh estuary at the south of Urmia Lake (Iran). International Journal of Environmental Resources, 5(4), 1047-1052.
- Ahmadi, R., Aliyev, A., Seidgar, M., Bayramov, A. and Ganji, S., 2012. Macroinvertebrate community differences on riverine parts and reservoirs of Zarrineh River. *American Journal of Agricultural and Biological Sciences*, 7(1), 71-75.
- Alves, R.G. and Lucca, J.V., 2000. Oligochaeta (Annelida: Clitellata) como indicador de poluição orgânica em dois córregos pertencentes à Bacia do Ribeirão do Ouro Araraquara (São Paulo-Brasil). *Brazilian Journal of Ecology*, 4(1-2), 112-117.
- Alves, R.G. and Gorni, G.R., 2007. Naididae species (Oligochaeta) associated aquatic macrophytes in two reservoirs (São Paulo, Brazil). Acta Limnologica Brasiliensia, 19(4), 407-413.
- Aliyev, A. and Ahmadi, R., 2010. Biodiversity of benthic invertebrates in Aras River. *Iranian Scientific Fisheries Journal*, 19, 131-142.
- Ardalan, A.A., Mooraki, N. and Sadeghi, M.S., 2011. Occurrence of Ophidonais serpentina in Potamon persicum from Jajrood River, Iran. Iranian Journal of Fisheries Sciences, 10(1), 177-180.
- Armendariz, L.C., 2000. Populationdynamics of *Stylaria lacustris*(Linnaeus, 1767) (Oligochaeta,

Naididae) in Los Talas, Argentina. *Hydrobiologia*, 438, 217-226.

- Arslan, N., Kara, D., Kokcu, C.A. and Ruzgar, M., 2014. Aquatic Oligochaeta (Annelida) of Dam Lakes Çatören and Kunduzlar (Turkey). *Zoosymposia*, 9, 70-76.
- Bagge, P., 1969. The succession of the bottom fauna communities in polluted estuarine habitats. *Limnologica*, 7, 87-94.
- Basim, Y., Farzadkia, M.,
  Jaafarzadeh, N. and Hendrickx,
  T., 2012. Sludge reduction by Lumbriculus variegatus in Ahvaz wastewater treatment plant. Iranian Journal of Environmental Health Science and Engineering, 9(4), 5.
- Baturina, M., Timm, T. and Loskutova, O., 2014. Oligochaete (Annelida, Clitellata) communities in lakes of the Ural Mountains (Russia). *Zoosymposia*, 9, 77-94.
- Brinkhurst, R.O., 1971a. The aquatic Oligochaeta known from Australia, New Zealand, Tasmania, and the Adjacent Islands. University of Queensland Papers, Department of Zoology, V. III(8), 34.
- Brinkhurst, R.O., 1971b. A guide for the identification of British aquatic Oligochaeta. Freshwater biological association, Scientific Publication, Titus Wilson and Sons LTD. Kendal, 22, 55.
- Brinkhurst, R.O. and Jamieson, B.G.M., 1971. Aquatic Oligochaeta of the world. University of Toronto, Canada, 860 P.
- Brinkhurst, R.O. 1982. Additional aquatic Oligochaeta from Australia

and New Zealand. Records of the Queen Victoria Museum. 78, 1-13.

- Brinkhurst, R.O. and Wetzel, M.J., 1984. Aquatic Oligochaeta of the world: supplement a catalogue of new freshwater species, descriptions and revisions. *Can. Tech. Rep. Hydrogr. Ocean Sci*, 44, 101.
- Brinkhurst, R.O., 1986. Guide to the freshwater aquatic Microdrile oligochaetes of North America. *Can. Spec. Publ. Fish. Aquat. Sci.*, 84, 259.
- Chapman, P.M., 2001. Utility and relevance of aquatic oligochaetes in ecological risk assessment. *Hydrobiologia*, 463, 149-169.
- Collado, R. and Schmelz, R.M., 2001. Oligochaete distribution patterns in two German hardwater lakes of different trophic state. *Limnologica*, 31(4), 317-328.
- Corbi, J.J., Jancso, M.A., Trivinho-Strixino, S. and Fragoso, E.N., 2004. Occurence of Oligochaeta living on larvae of Odonata from Ipeúna (São Paulo State, Brazil). *Biota Neotrop.*, 4(2), 3.
- Corbi, J.J., Trivinho-Strixino, S. and Alves, R.G., 2005. Records of oligochaetes in freshwater sponges, on bryozoarians and on colonial hydrozoans from Brazil. *Brazilian Journal of Biology*, 65(1), 187-188.
- **Davis, R.J., 1982.** New records of aquatic Oligochaeta from Texas, with observations on their ecological characteristics. *Hydrobiologia*, 96, 15-29.
- Egglishaw, H.J., 1980. Benthic invertebrates of streams on the Alburz Mountain Range near

Tehran, Iran. *Hydrobiologia*, 69(**1-2**), 49-55.

- **Erseus, Ch. and Gustarsson, L., 2002.** A proposal to regard the former family Naididae as a subfamily within Tubificidae (Annelida, Clitellata). *Hydrobiologia*, 485, 253-256.
- Ghorbanzadeh Zaferani, S.Gh., Machinchian Moradi, A., Mousavi Nadushan, R., Sari, A.R. and Fatemi, S.M.R., 2017. Spatial and temporal patterns of benthic macrofauna in Gorgan Bay, south Caspian Sea, Iran. Iranian Journal of Fisheries Sciences, 16(1), 252-274.
- Gorni, G.R. and Alves, R.G., 2006. Naididae (Annelida, Oligochaeta) associated with *Pomacea bridgesii* (Reeve) (Gastropoda Ampullaridae). *Revista Brasileira de Zoologia*, 23(4), 1059-1061.
- Gorni, G.R. and Alves, R.G., 2007. Naididae (Annelida, Oligochaeta) associated with briophytes in Brotas, State of Sao Paula, Brazil. *Revista Brasileira de Zoologia*, 24(2), 518-519.
- Jablonska, A., 2014. Oligochaete communities of highly degraded urban streams in Poland, central Europe. *North-Western Journal of Zoology*, 10(1), 74-82.
- Jablonska, A. and Pesic, V., 2014. Five species of aquatic oligochaetes new to Iran with an updated checklist. Oceanological and Hydrobiological Studies, *International Journal of Oceanography and Hydrobiology*, 43(1), 100-105.

- Juget, J. and Lafont, M., 1994. Theoretical habitat templets, species traits, and species richness: aquatic Oligochaetes in the Upper Rhône River and its floodplain. *Freshwater Biology*, 31, 327-340.
- Krieger, K.A. and Stearns, A.M., 2010. Atlas of the aquatic oligochaete worms. Recorded at the Old Woman Creek, Heidelberg University, Ohio, USA, February 2010, 32 P.
- Learner, M.A., Lochhead, G. and Hughes, B.D., 1978. A review of the biology of the British Naididae (Oligochaeta) with emphasis on the lotic environment. *Freshwater Biology*, 8, 357-375.
- Lee, J. and Jung, J., 2015. Six Korean new records of the *Nais* species (Annelida, Clitellata, Naididae). *Korean Journal of Environmental Biology*, 33(2), 153-159.
- Lerberg, S.B., Holland, A.F. and Sanger,D.M., 2000. Responses of tidal creek macrobenthic communities to the effects of watershed development. *Estuaries*, 23(6), 838-853.
- Loden, M., 1981. Reproductive ecology of Naididae (Oligochaeta). *Hydrobiologia*, 83, 115-123.
- Martin, P., Martinez-Ansemil, E., Pinder, A., Timm, T. and Wetzel, M.J., 2008. Global diversity of oligochaetous clitellates ("Oligochaeta"; Clitellata) in freshwater. *Hydrobiologia*, 595, 117-127.
- Martinez-Ansemil, E. and Collado, R., 1996. Distribution patterns of aquatic oligochaetes inhabiting

watercourses in the northwestern Iberian Peninsula. *Hydrobiologia*, 334, 73-83.

- Martinovic-Vitanovic, V., Djikanovic,
  V., Obradovic, S. and Kalafatic,
  V., 2007. Composition and structure of the Oligochaeta (Annelidae) in benthic assemblages of the Danube River in the Belgrade region during May and October of 2004. *Ekológia (Bratislava)*, 26(2), 174-189.
- Mehdipour, N., Gerami, M.H. and Nemati, H., 2018. Assessing benthic of health hard substratum macrobenthic community using soft bottom indicators and their relationship with environmental condition. Iranian Journal of Fisheries Sciences, 17(4), 641-656. DOI: 10.22092/ijfs.2018.116991.
- Milbrink, G., 1987. Biological characterization of sediments by standrdized tubificid bioassays. *Hydrobiologia*, 155, 267-275.
- Montanholi-Martins, M.C. and Takeda, A.M., 2001. Spatial and temporal variations of oligochaetes of the Ivinhema River and Patos lake in the upper Paraná river basin, Brazil. *Hydrobiologia*, 463(1-3), 197-205.
- Nazarhaghighi, F., Timm, Т., Mousavi Nadoushan, R., Shabanipour, N., Fatemi, M.R. and Mashinchian Moradi, A., **2014.** Oligochaetes (Annelida, Clitellata) the Anzali in International Wetland. northwestern Iran. Estonian Journal of Ecology, 63(3), 130-144.
- Nijboer, R.C., Wetzel, M.J. and Verdonschot, P.F.M., 2004.

Diversity and distribution of Tubificidae. Naididae. and Lumbriculidae (Annelida: Oligochaeta) in the Netherlands: an evaluation of twenty years of monitoring data. Hydrobiologia, 520, 127-141.

- Paoletti, A. and Sambugar, B., 1984. Oligochaeta of the middle Po River (Italy): principal component analysis of the benthic data, *Hydrobiologia*, 115, 145-152.
- Pinder, L.C.V., 1986. Biology of freshwater Chironomidae. Annual Review of Entomology, 31, 1-23.
- Pinder, A.M. and Brinkhurst, R.O., 1994. A preliminary guide to the identification of the microdrile Oligochaeta of Australian inland waters. Cooperative research center for freshwater ecology, Albury. 1, 144.
- Pinder, A., 2010. Tools for identifying selected Australian aquatic oligochaetes (Clitellata: Annelida).
  Museum Victoria Science Reports. 13, 1-26.
- **Pourang, N., 1996.** Heavy metal concentrations in surficial sediments and benthic macroinvertebrates from Anzali wetland, Iran. *Hydrobiologia*, 331, 53-61.
- Sanger, D.M., Holland, A.F. and Scott, G.I., 1999. Tidal creek and salt marsh sediments in South Carolina coastal estuaries: II. Distribution of organic contaminants. Archives of environmental contamination and toxicology, 37(4), 58-71.
- Schenkova, J. and Helesic, J., 2006. Habitat preferences of aquatic

Oligochaeta (Annelidae) in the Rokytna River, Czech Republic - a small highland stream. *Hydrobiologia*, 564, 117-126.

- Smith, D.G., 2001. Pennak's freshwater invertebrates of the United States, Porifera to Crustacea. Fourth edition, Johns Wiley and Sons, 664 P.
- Smutna, M., Hilscherova, K.,
  Paskova, V. and Marsalek, B.,
  2008. Biochemical parameters in *Tubifex tubifex* as an integral part of complex sediment toxicity assessment. *Journal of Soils and Sediments*, 8, 154-164.
- Stephenson, J., 1920. On a collection of Oligochaeta from the lesser known parts of India and from eastern Persia. *Memoirs of the Indian Museum*, 7(3), 191-261.
- Szczesny, B., 1974. The effect of the sewage from the Town of Krynica on the benthic invertebrates communities of the Kryniczanka stream. *Acta Hydrobiologica*, 16(1), 1-29.
- Tas, M., Kirgiz, T. and Arslan, N., 2011. Dynamics of Oligochaeta fauna in Sazlidere stream (Edirne,Turkey) with relation to environmental factors. Acta Zoologica Bulgarica, 63(2), 179-185.
- Timm, T. and Martin, P., 2015. Clitellata: OligochaetaIn. Rogers JHTC, editor. Thorp and Covich's freshwater invertebrates (Fourth Edition). Academic Press, Boston, pp. 529-549.
- Verdonschot, P.F.M., 1999. Microdistribution of oligochaetes in a soft-

bottomed lowland stream (Elsbeek; The Netherlands). *Hydrobiologia*, 406, 149-163.

- Verdonschot,P.F.M.,2001.Hydrologyandsubstrates:determinantsandoligochaetedistribution in lowland streams (TheNetherlands).Hydrobiologia,463,249-262.
- Wentworth, C.K., 1922. A scale of grade and class terms for clastic sediments. *The Journal of Geology*, 30(5), 377-392.
- Wetzel, M.J., Kathman., R.D., Fend, and Coates, S. K.A., 2000. Taxonomy, systematic and ecology of freshwater oligochaeta. Workbook Prepared for North American Benthological Society Technical Information Workshop, 48<sup>th</sup> Annual Meeting, Keystone Resort, CO., 120 P.
- Wildsmith, M.D., Rose, T.H., Potter,
  I.C., Warwick, R.M. and Clarke,
  K.R., 2011. Benthic macroinvertebrates as indicators of environmental deterioration in a large microtidal estuary. *Marine Pollution Bulletin*, 62, 525-538.
- Yildiz, S., Ustaoğlu, M.R. and Balik, S., 2007. The Oligochaeta (Annelida) fauna of Yuvarlak stream (Köyceğiz-Turkey). *Turkish Journal* of Fisheries and Aquatic Sciences, 7, 1-6.